

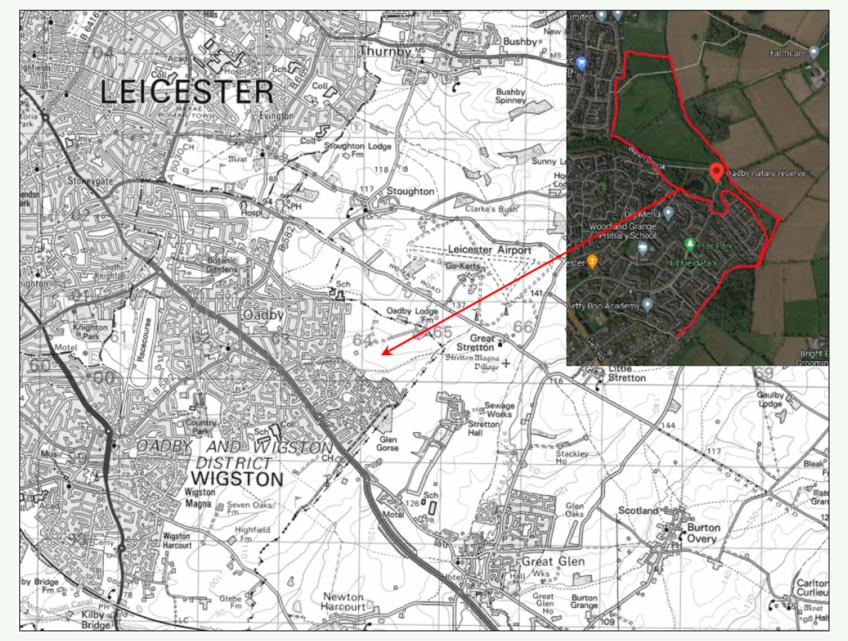
## Application Ref. No. 22/00448/OUT Land at Oadby Grange Near Devonia Road, Oadby, Leicester, LE2 4UJ

Outline application (all matters reserved) for delivery and expansion of Community Country Park (including footpaths, car parking, habitat creation, landscaping, play space), retention of agricultural land (including provision of access), Medical Centre (use class E), Care Home Facility (use class C2) providing up to 65 bed spaces, Community Hub Building (use class E/F), and up to 147no. residential dwellings (use class C3) with associated access, drainage, car parking, internal roads, landscaping, infrastructure and associated works.

> Oadby & | Our borough -Wigston | the place to be



#### Site Location





KEY SITELOCATION

### **Redline PLan**

#### Footpath and Bridleway Network





Oadby & Wigston BOROUGH COUNCIL



#### Illustrative Masterplan



SITE LOCATION



KEY

C



PLAY AREA/ POCKET TRIM TRAIL

PROPOSED PLANTING

(SUBJECT TO DETAILED SURVEY)

2

3



RESIDENTIAL BUILT FORM

RETAINED ACCESS TO AGRICULTURAL USE



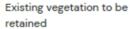
### Landscape Character Areas











Existing grassland retained





Informal mown footpath S routes through in addition to hard surfaced (hoggin) PRoW

Small ecological pond



Oadby & Wigston BOROUGH COUNCIL

route





#### Play Area



Timber play equipment to provide physical, social and imaginative play opportunities for a range of ages.



Ornamental planting with a strong sensory quality, boulders provide a playful element to the planting and encourage children to engage with nature



A mound with tree planting encourages climbing and for children to interact with nature.



Large swathes of shrub planting with winter interest such as Cornus sp. creates year round interest and simplifies maintenance.



all weather.



Seats and picnic benches Multi-stem trees with striking promotes social cohesion. Tree bark (such as Betula utilis planting around these seating 'Jacquemontii') provide a areas provide shelter and textural element and provide promote a pleasant climate in further encouragement for children and visitors to engage with nature.



#### **Central Green Corridor**



Areas of existing vegetation managed to allow access through informal footpaths to areas of the Country Park that are currently inaccessible. Areas of existing vegetation managed for wildlife habitat. Access in these areas will be limited to the existing PRoW, with its surface repaired and improved: light touch permeable hoggin surface.



Timber edged bark mulch path through existing vegetation. Exact route to be determined on site to minimise impact to existing vegetation.



Wildflower meadow along the edge of the existing vegetation and as part of the green corridor within the centre of the development to create eco-tones and an attractive edge to the development.



# 100m 3 800000 2 0 4 00

#### **SUDS** Corridor



SuDS basin designed with areas of permanent wetland habitat. Planting to reflect the variations in soil conditions to create a rich biodiverse feature that is visually attractive.



Swale feature along the edge of the development with tree and shrub planting to create a diverse habitat and visual feature within the Country Park.



Wildflower meadow will be in and around the SuDS basins residential edge and provide to provide visual interest. As well as habitat and foraging feature. opportunities for wildlife.



Planting within the swales will chosen for the soil condition create visual interest along the additional biodiversity to the



### Village Green



A highly floristic wildflower meadow creates habitat and foraging opportunities for wildlife and brings a burst of colour during the summer months



A viewing deck provides opportunities for residents to engage with the pond and the wildlife that it attracts.

Feature tree planting helps to create a legible and navigable open space. Species will be chosen for their architectural form or seasonal colour.

Street tree planting helps to define the edge between the streetscape and the areas of open space within the Country Park





Aquatic and wetland planting Knee rail fencing helps to provides foraging and habitat delineate the space for opportunities for wildlife in pedestrians. addition to enhancing the visual amenity of the greens.



#### **Oadby Grange Pond**





Boardwalk decking allows Existing vegetation will be residents and visitors the enhanced with further pond opportunity to view wildlife edge mixes of planting to create around the pond whilst a biodiverse environment with restricting access to ensure a high level of visual amenity. wildlife can thrive, undisturbed within the space





pedestrians.

Knee rail fencing helps to Street trees will be under delineate the space for planted with bulbs to provide seasonal interest and early nectar opportunities for wildlife.



#### Southern Green Corridor





Trim trail equipment within glades will provide an additional play opportunity within the Country Park and promote active lifestyles.

Species that encourage foraging such as Blackthorn, hazel and rosehips will provide an interactive space within the Country Park



A potential allotment space creates opportunities for growing and supporting health and well being for residents.



Opportunities to create log piles and hibernacula within the existing vegetation to create shelter and nesting opportunities for wildlife.





#### **Gateway Green**



Shrubs and planting with a sensory quality will be used around the connection to the buildings to create an attractive and engaging landscape for residents and users.





Street tree planting will be used to bring further landscaping to the entrance of the development.




A mix of low growing shrubs, herbaceous plants and bulbs that tolerate shade will be grown in swathes at the edges of existing vegetation to create visual interest and habitat for wildlife.







### Medical Facility (Indicative Sketch)



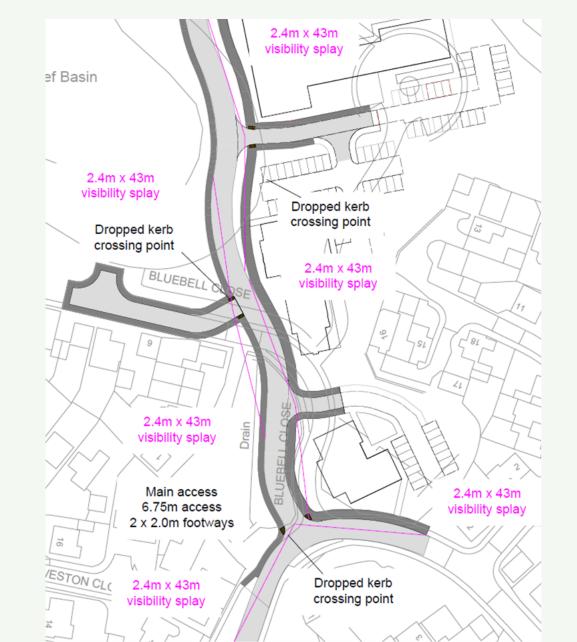
Oadby & | Our borough -Wigston | the place to be



Oadby & Wigston BOROUGH COUNCIL



#### **Access Alterations**





### A6/Florence Wragg Way Improvements

